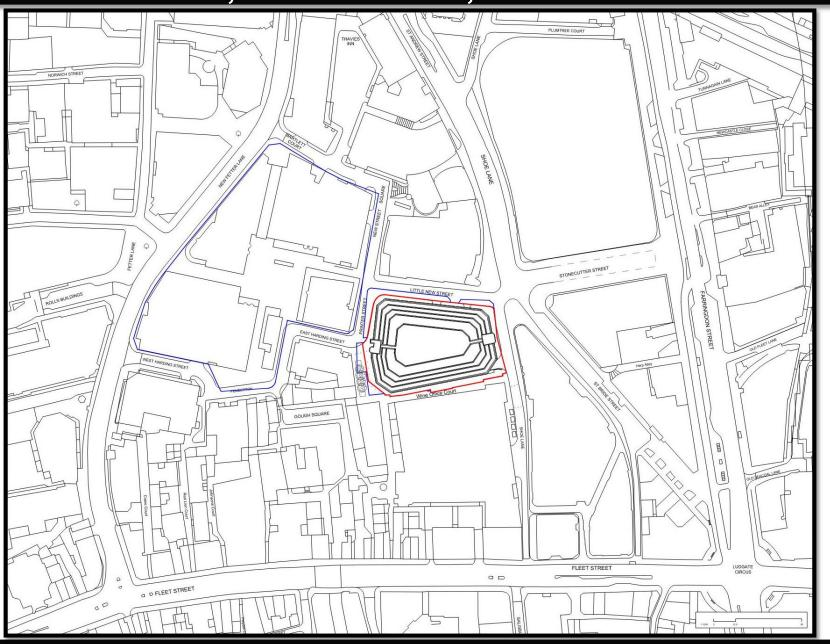
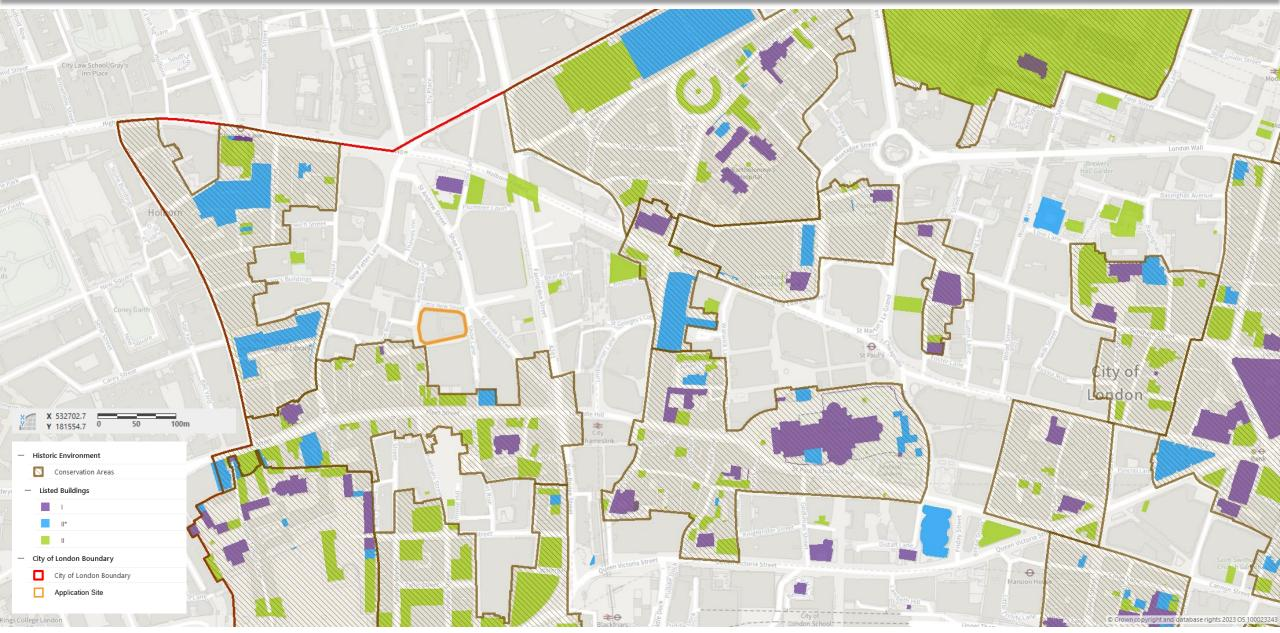
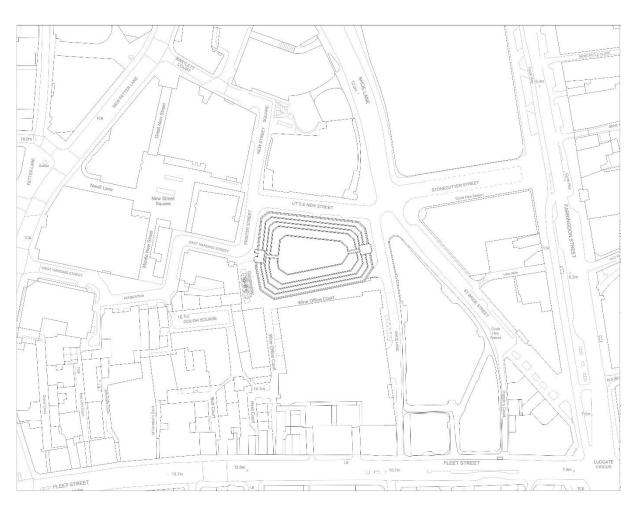


Hill House, 1 Little New St, London EC4A 3TR Planning Applications Sub-Committee 9 April 2024



Hill House, 1 Little New St, London EC4A 3TR





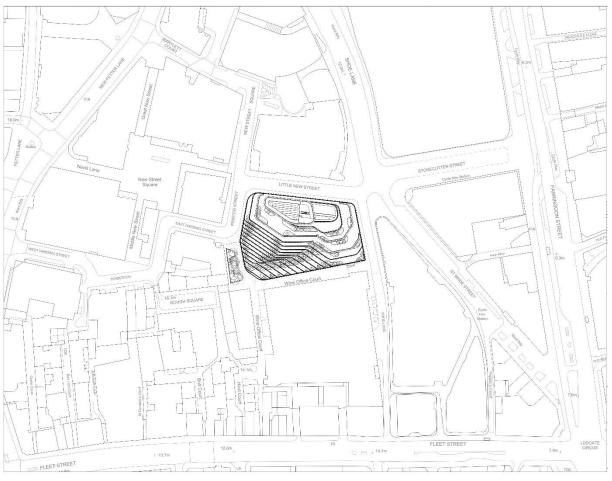




Photo: View from Stonecutter St. looking southwest (Application site)



Photo: View from Wine Office Court looking northeast (Application site)







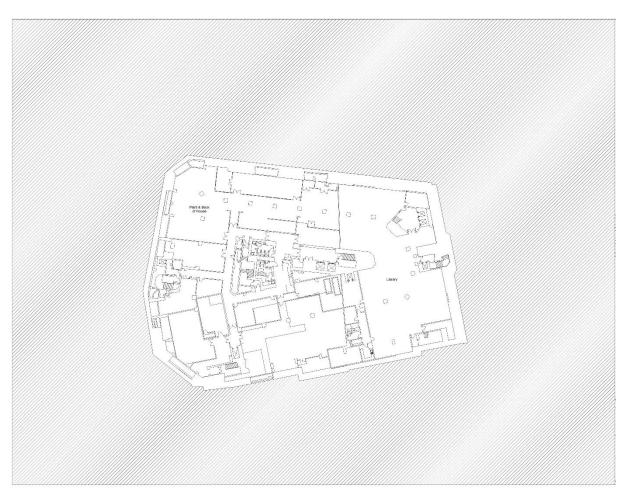
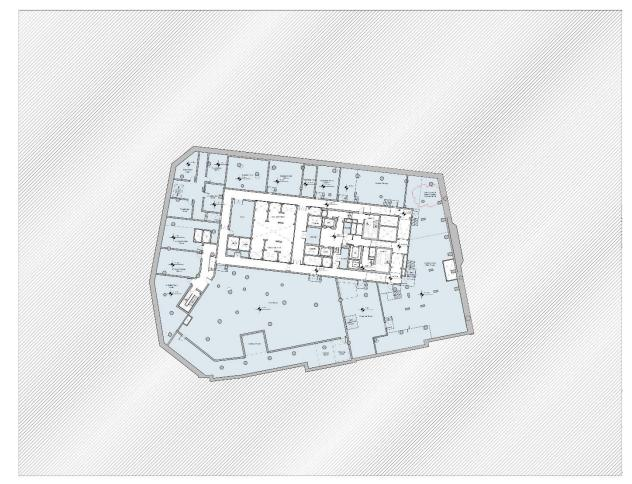


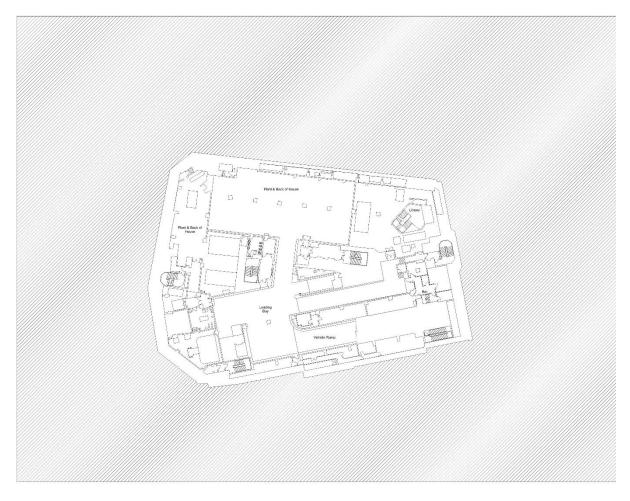
Photo: View from Printer Street looking south (Application site)



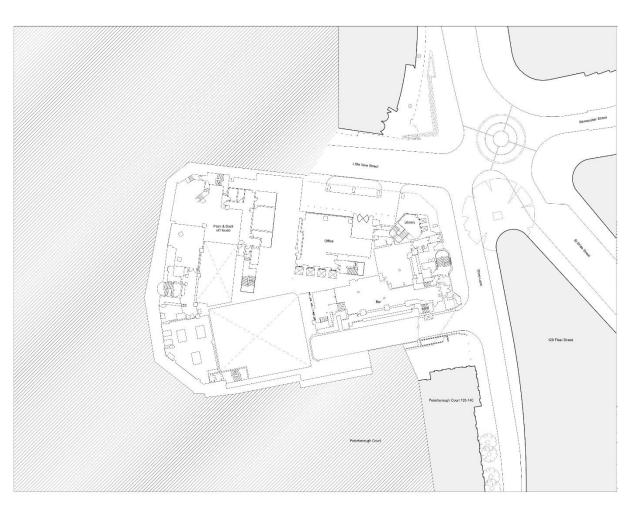








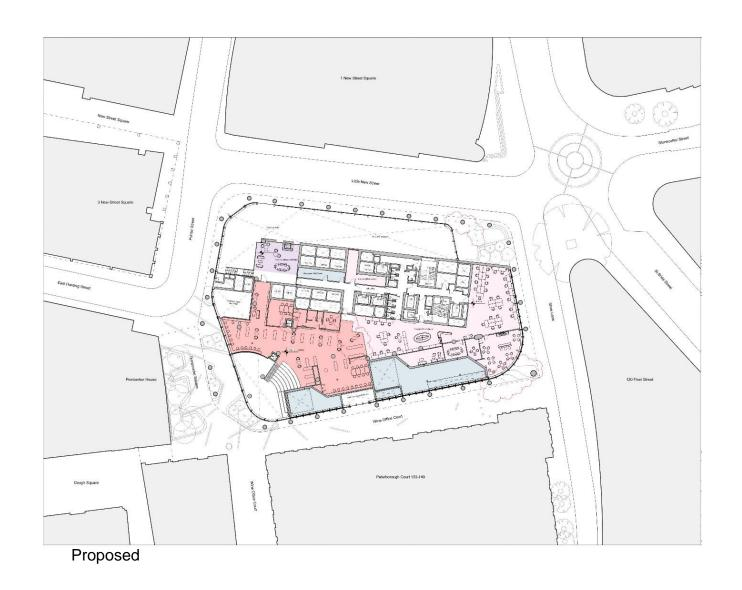


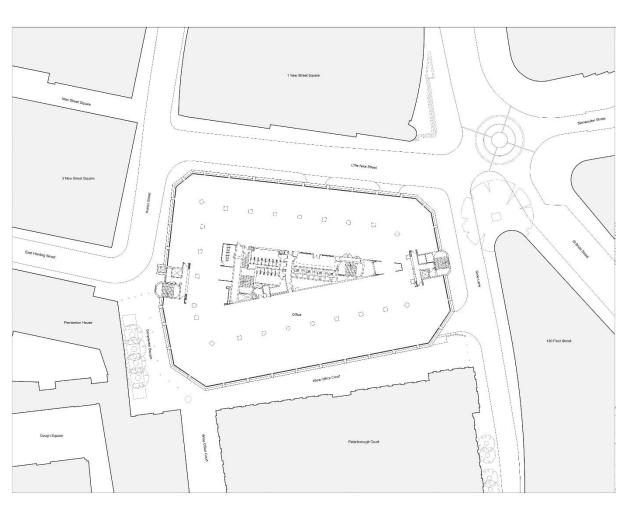




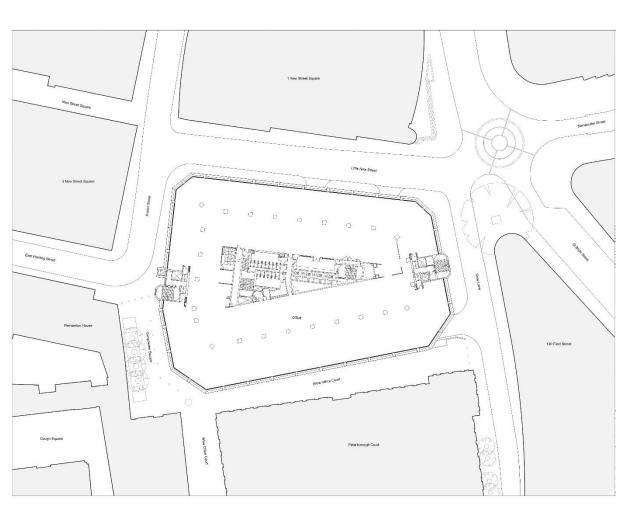




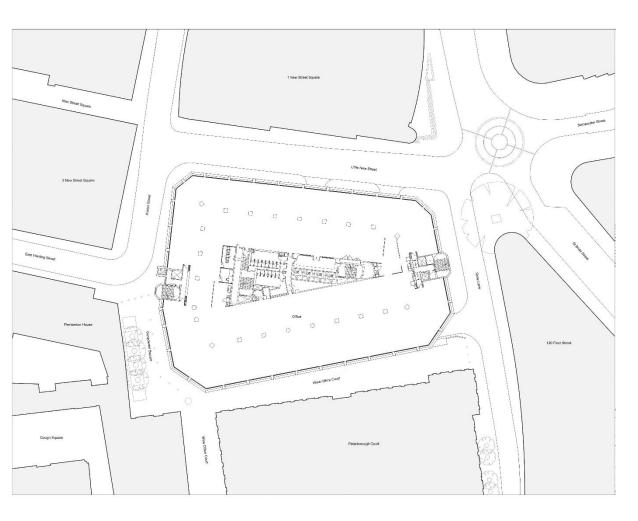




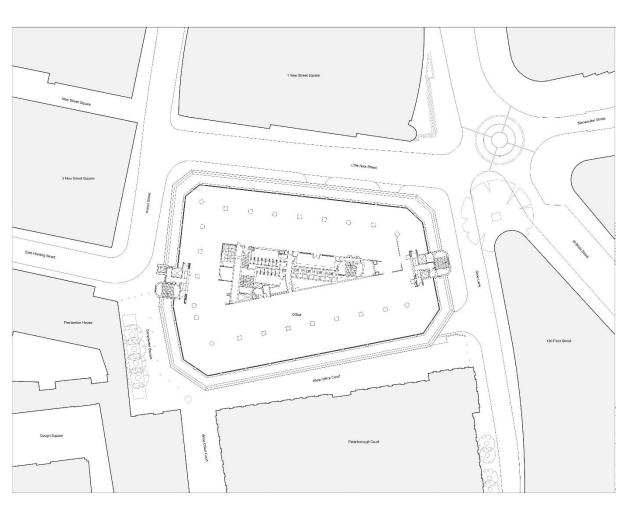




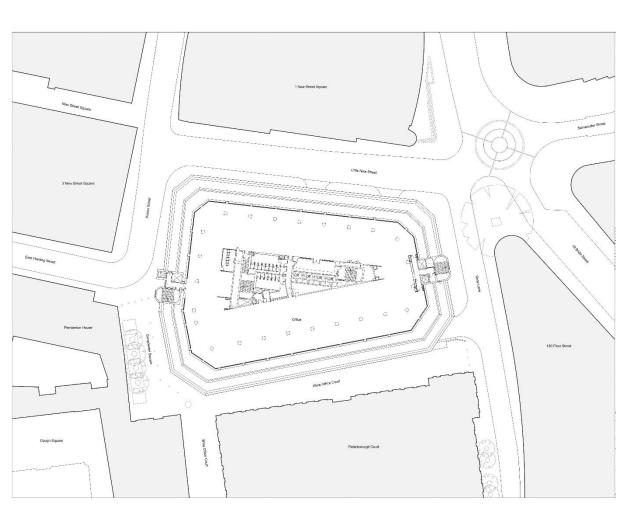




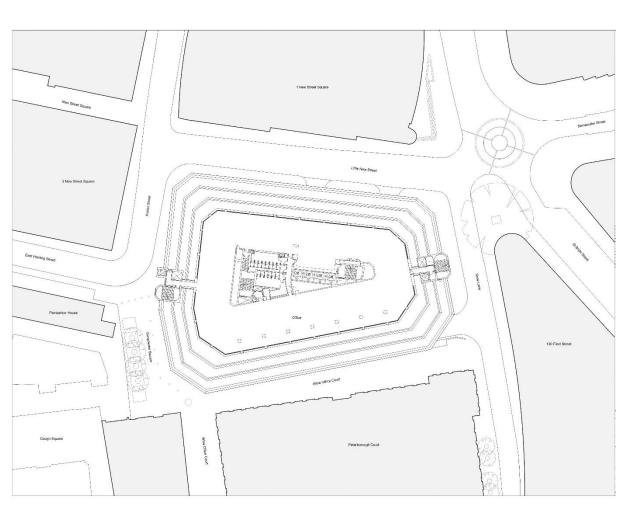




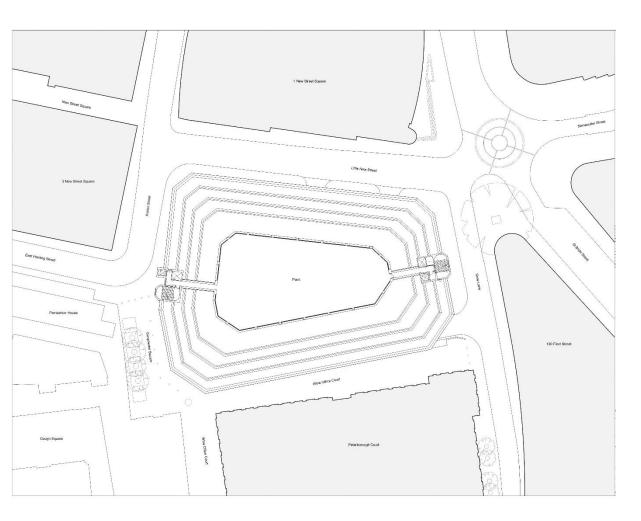




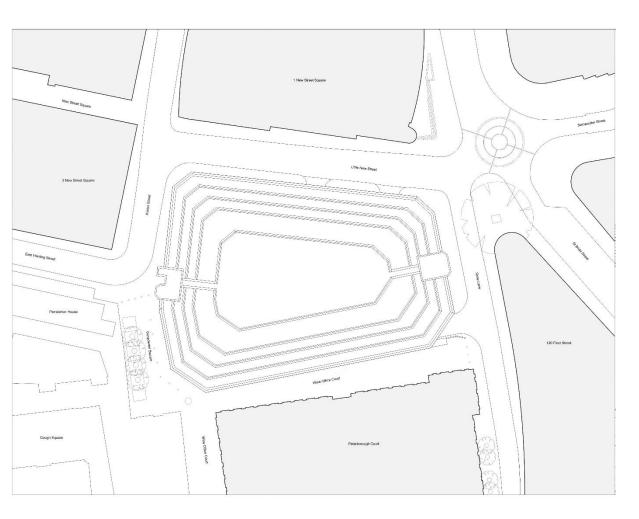




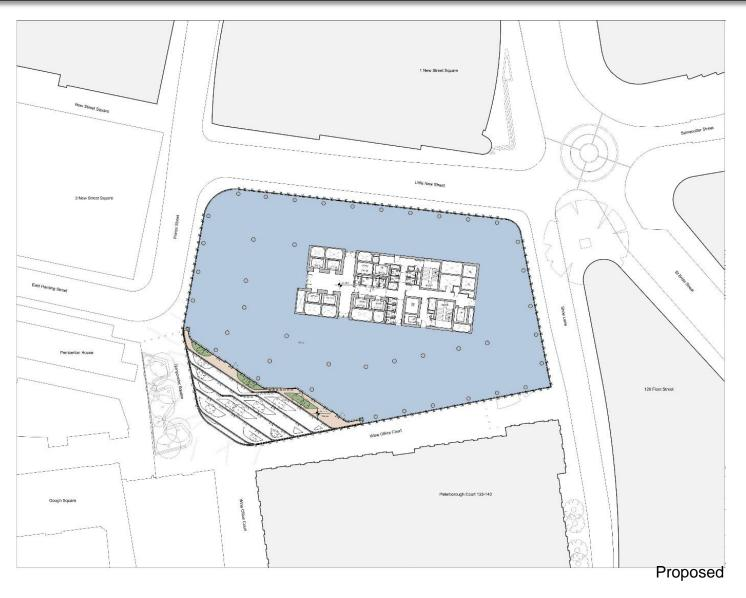


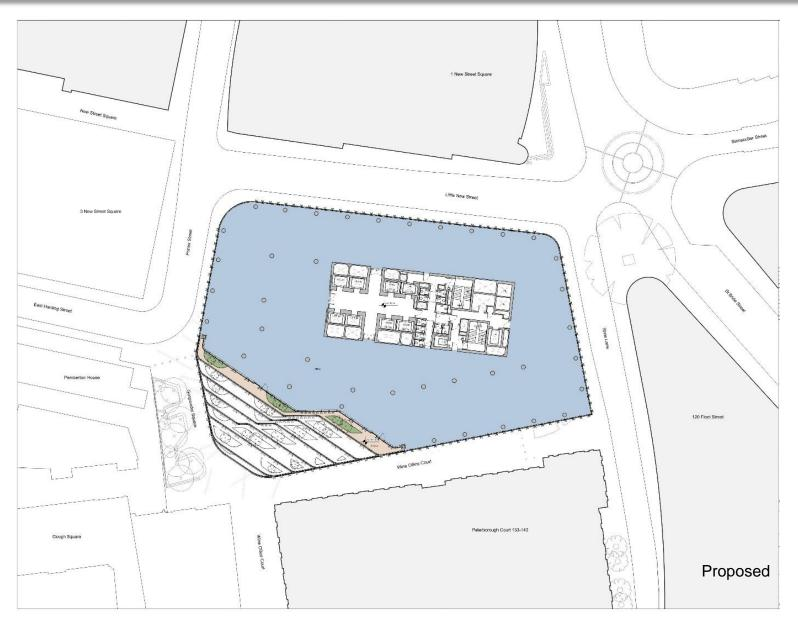


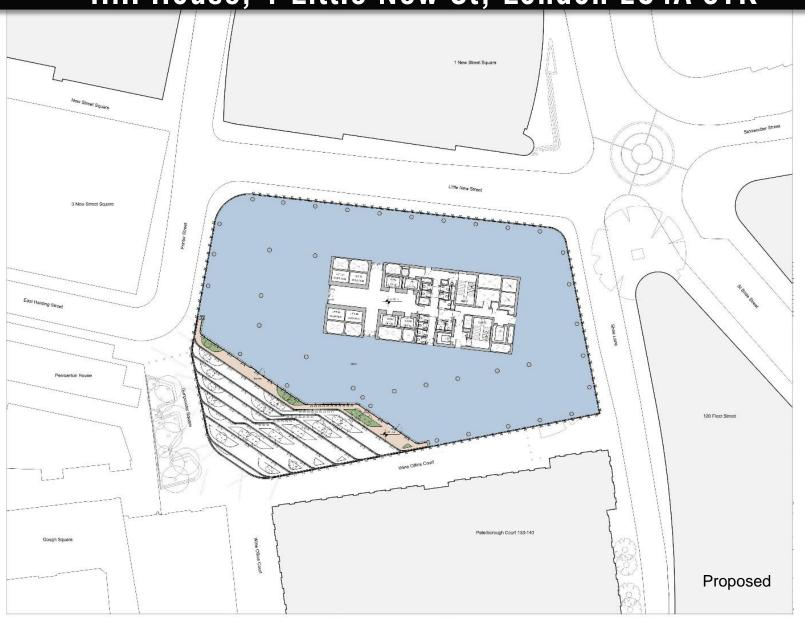






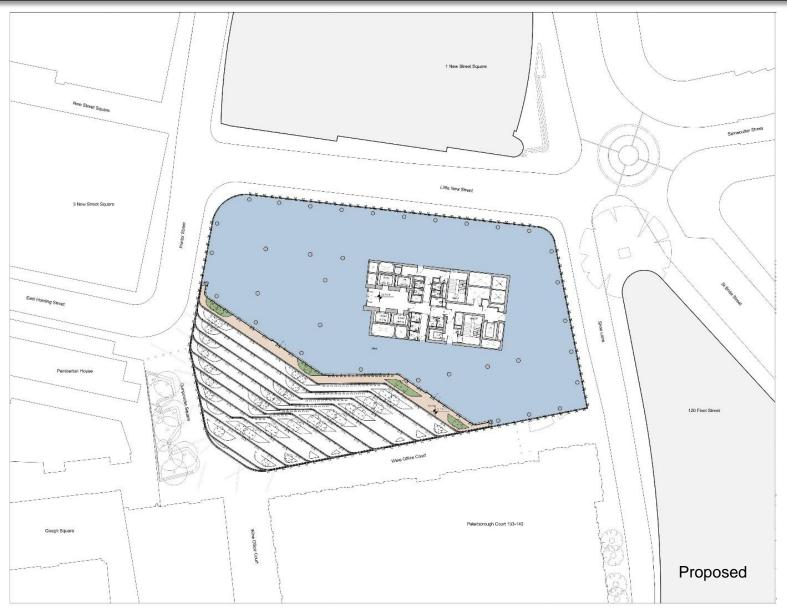






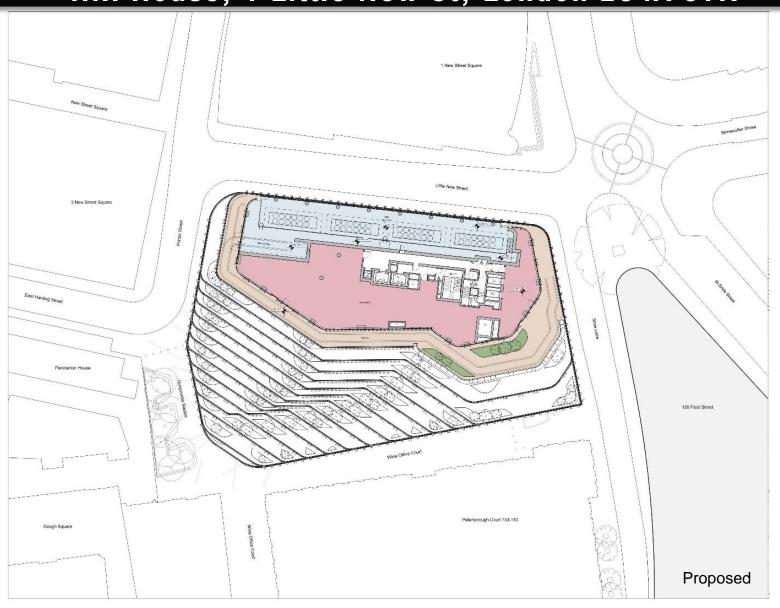


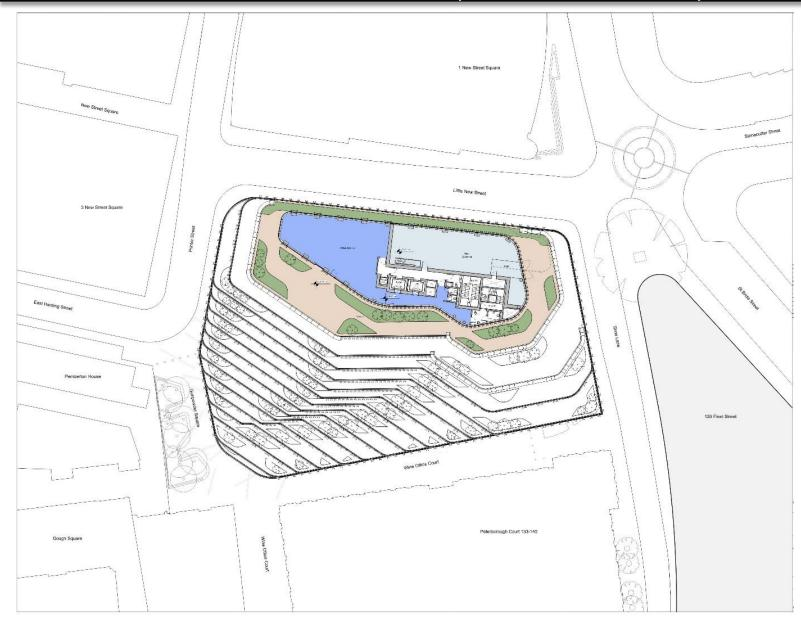




Hill House, 1 Little New St, London EC4A 3TR 3 New Street Square Proposed

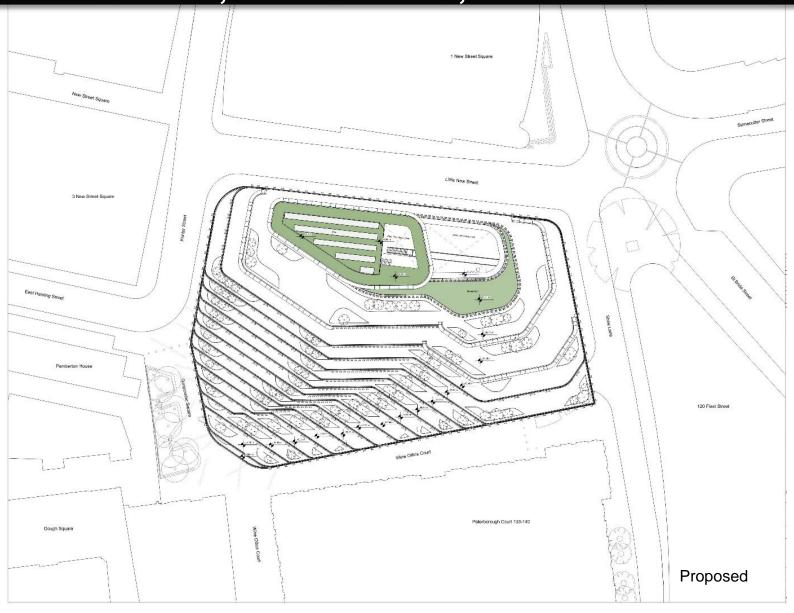








Proposed




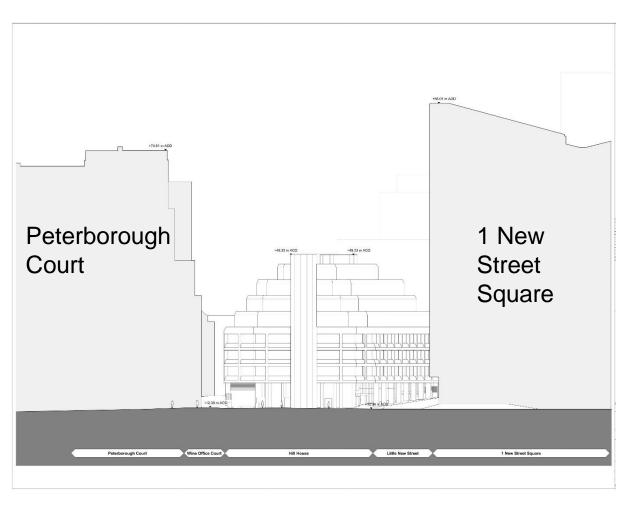


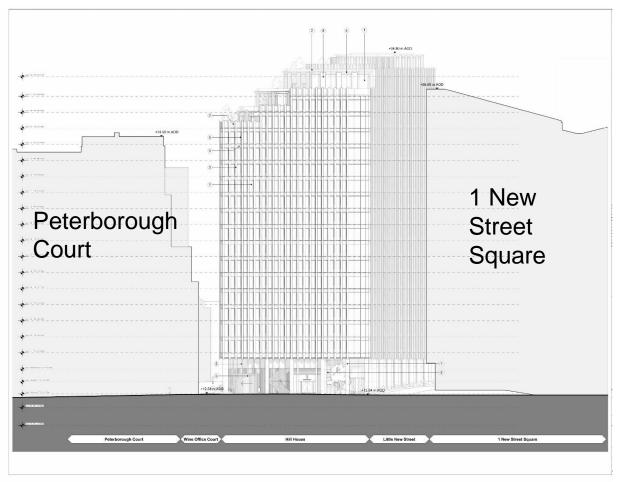




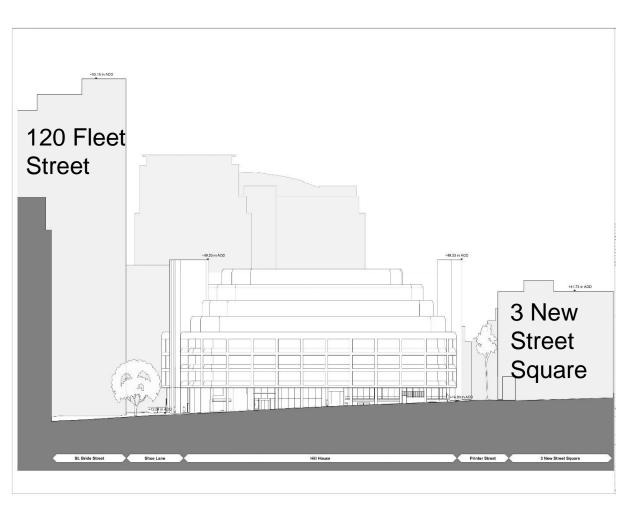










Existing Proposed

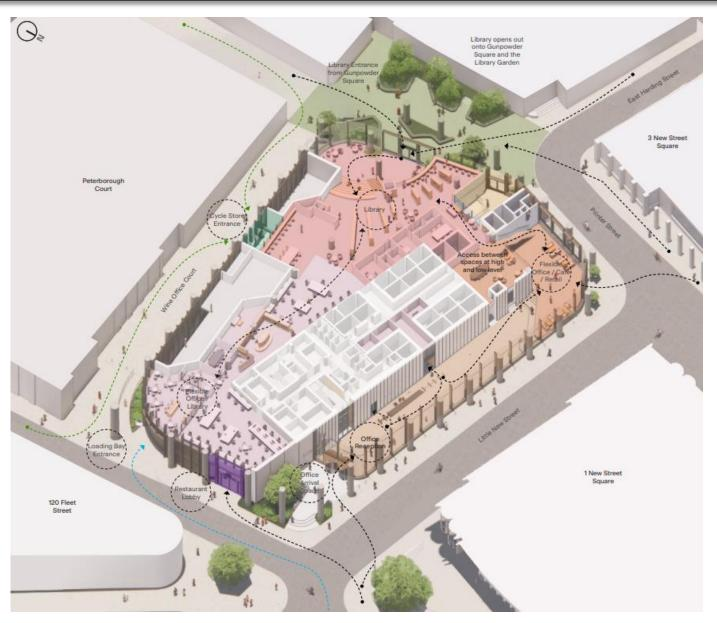


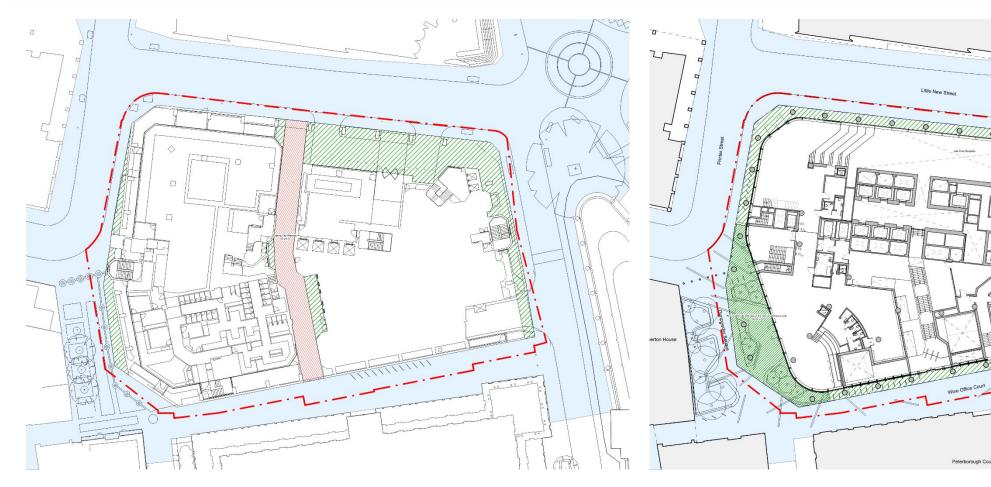


Existing Proposed











Existing

City Walkway: 174 m² Permissive Paths: 382 m²

Total: **556** *m*²

Proposed

Re-provided City Walkway in the form of permissive path: 194 m²

Permissive Paths: 414 m²

Total: *608 m*²

The Proposed Development is targeting the following:

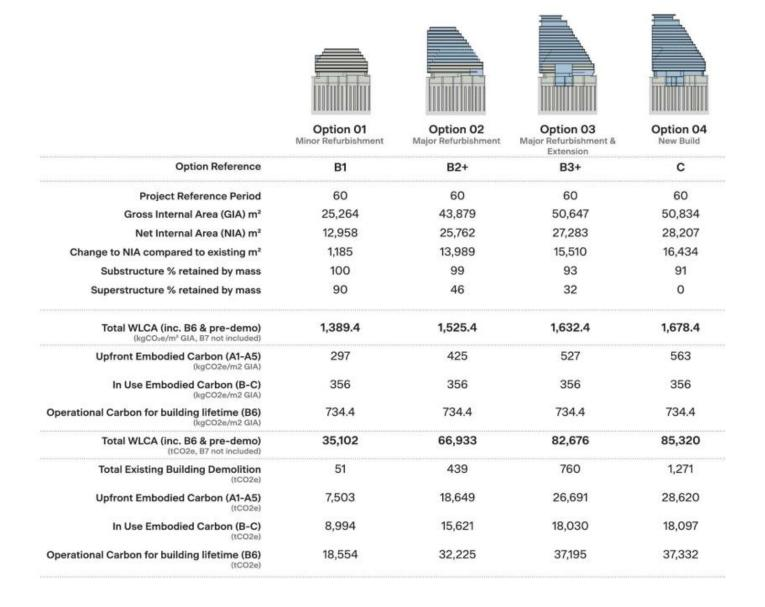
BREEAM: Excellent (Outstanding aspiration)

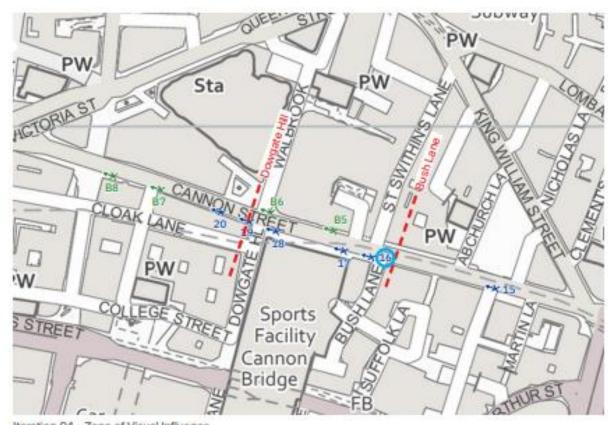
WELL: Gold (Platinum aspiration)


NABERS: 5 Stars (5.5 Stars aspiration)



Water Rainwater collection, water leak detection, low-volume flushing, water faucets/showers with a low flow rate. Relevant BREEAM credits related to the selection of the above strategies have been targeted.







Iteration 04 - View 16 - Wireline zoomed in view from Cannon Street

Proposed – with red line showing 120 Fleet Street and blue dashed line showing proposed development at Hill House



Heritage and townscape - Existing view - St Paul's Cathedral from the Monument



Heritage and townscape - Proposed view - St Paul's Cathedral from the Monument



Existing View from LVMF 16B.1 with 120 Fleet Street



Proposed View from LVMF 16B.1 with 120 Fleet Stree

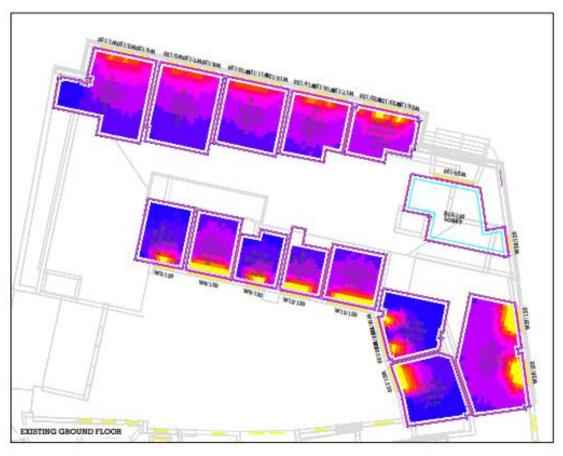


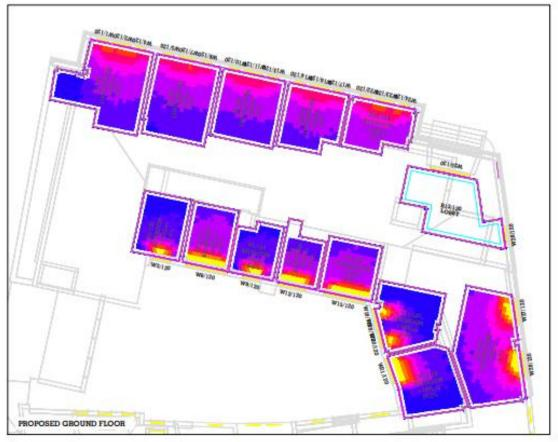


Proposed View with 120 Fleet Street

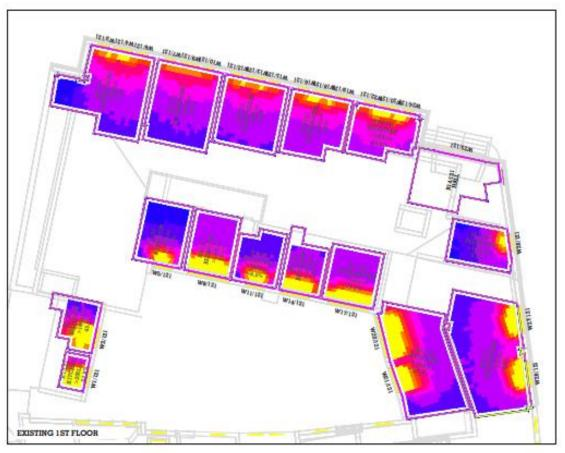


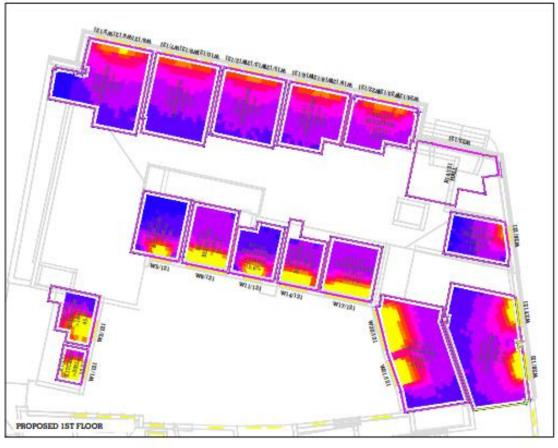
Daylight / sunlight impacts (radiance assessment) - Pemberton House



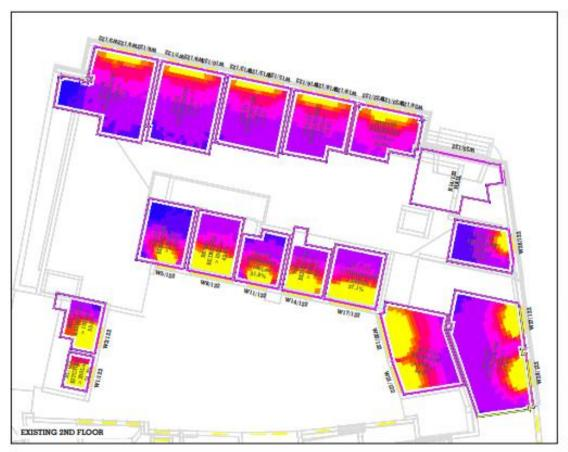


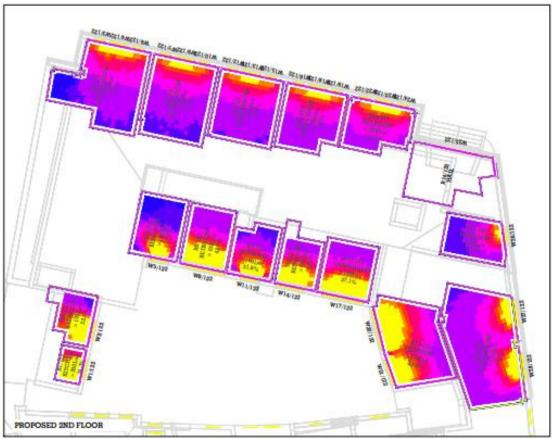
Existing Proposed



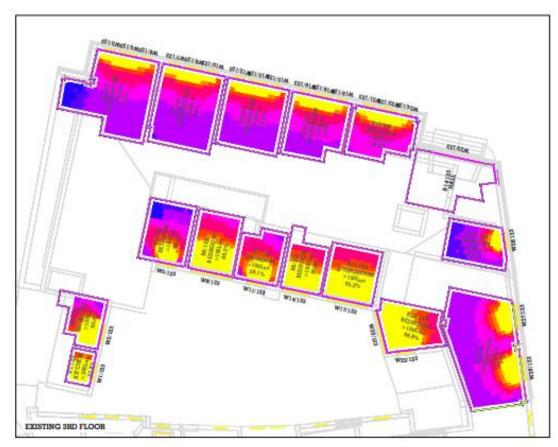


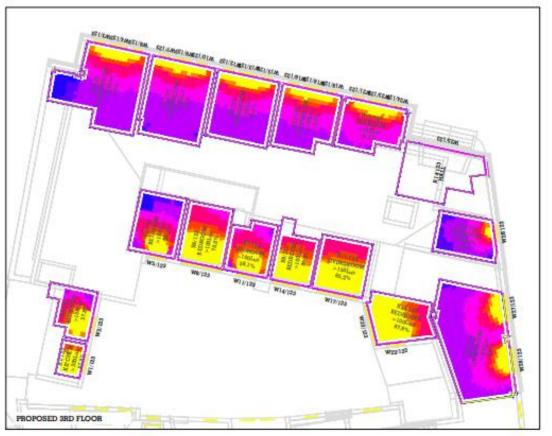
Existing Proposed



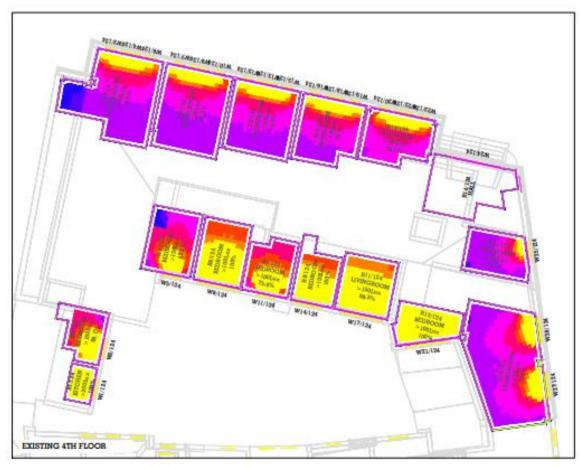


Existing Proposed



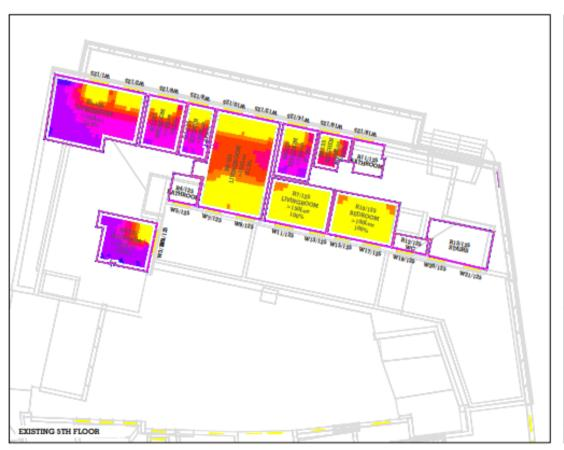


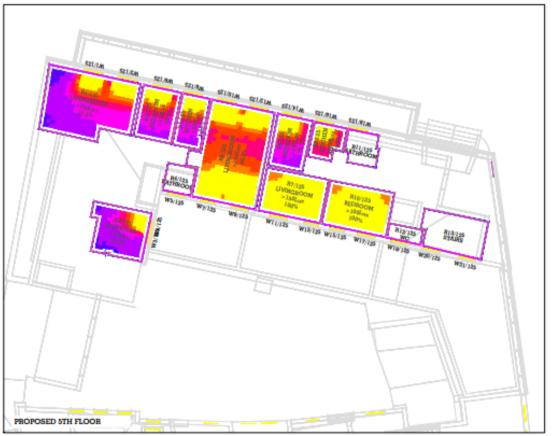
Existing Proposed



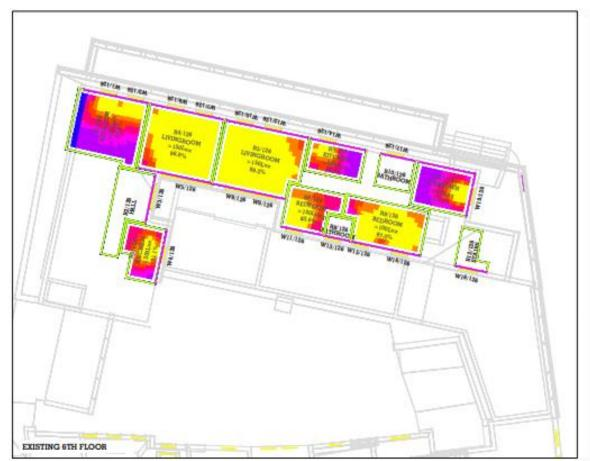


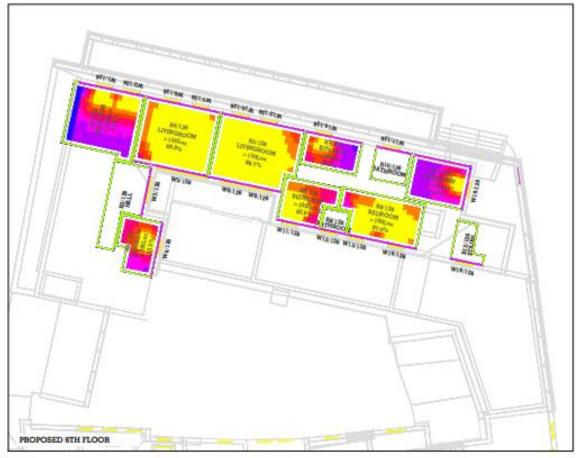
Existing Proposed





Existing Proposed





Existing Proposed

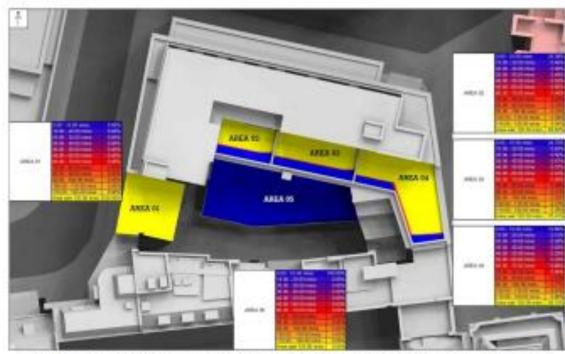


Figure 68: 2hrs sun contour analysis, roottop/courtyard amenity for Pemberton House - existing 21 March

Existing

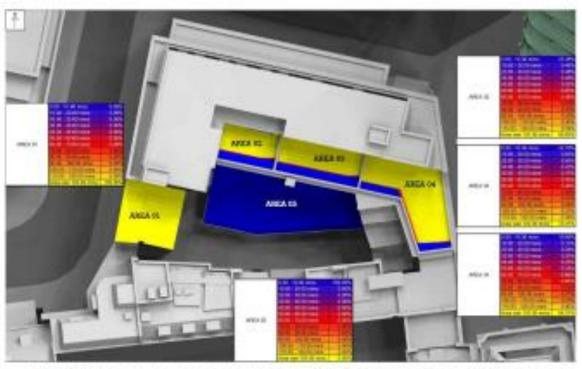


Figure 09: 2hrs sun contour analysis, rooftop/courtyard for Pemberton House - proposed 21 March

Proposed




Figure 10: 2hrs sun contour analysis, public open spaces at street level - existing 21 March

Existing


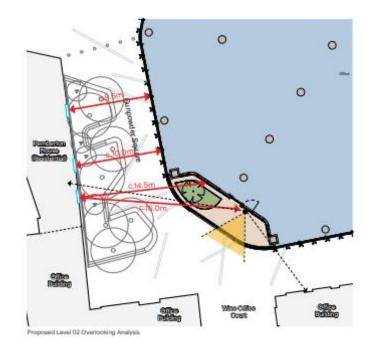


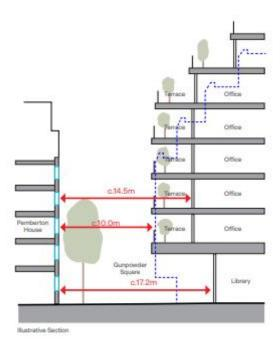
Figure 11: 2hrs sun contour analysis, public open spaces at street level – proposed 21 March

Proposed




Wide angled panorama view from Level 02 Terrace





Overlooking and privacy - Pemberton House



Overall Illustrative Terrace Lighting Strategy - Extract from Lighting Strategy Report



Detailed Illustrative Terrace Lighting Strategy - Extract from Lighting Strategy Report

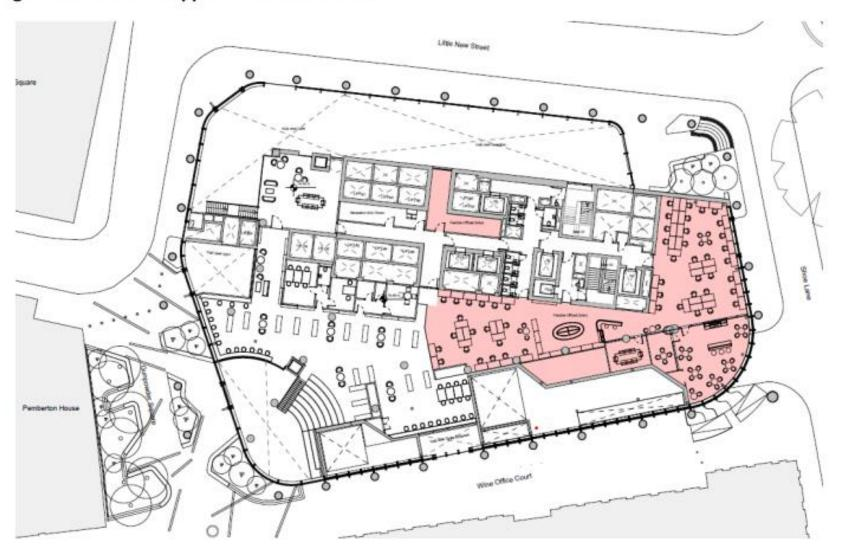
Figure 1. Demise 1 - Upper Ground Floor

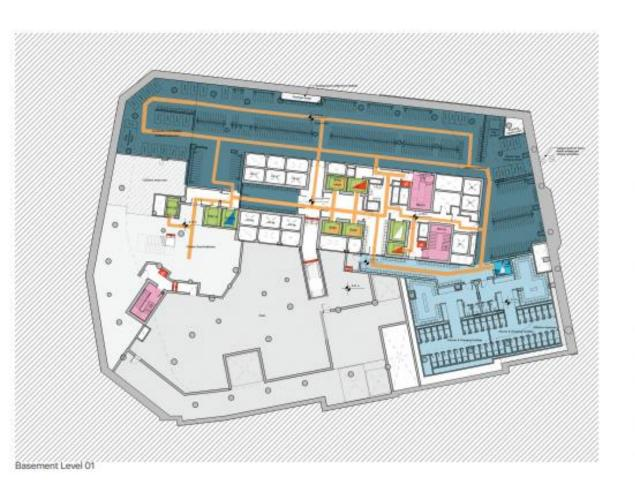


Figure 2. Demise 1 - Upper Ground Mezzanine



Figure 3. Demise 2 - Upper Ground Mezzanine











Proposed Visualisation of the Library & Gunpowder Square (looking south)



Proposed Visualisation of the Library



Proposed Visualisation of Hill House (looking north east)



Proposed Visualisation illustrating landscaped terraces (looking north east)



Proposed Visualisation of the Library & Gunpowder Square (looking north)





Proposed Visualisation of the Library & Gunpowder Square (looking south)



Next Planning Applications Sub-Committee 17 April 2024